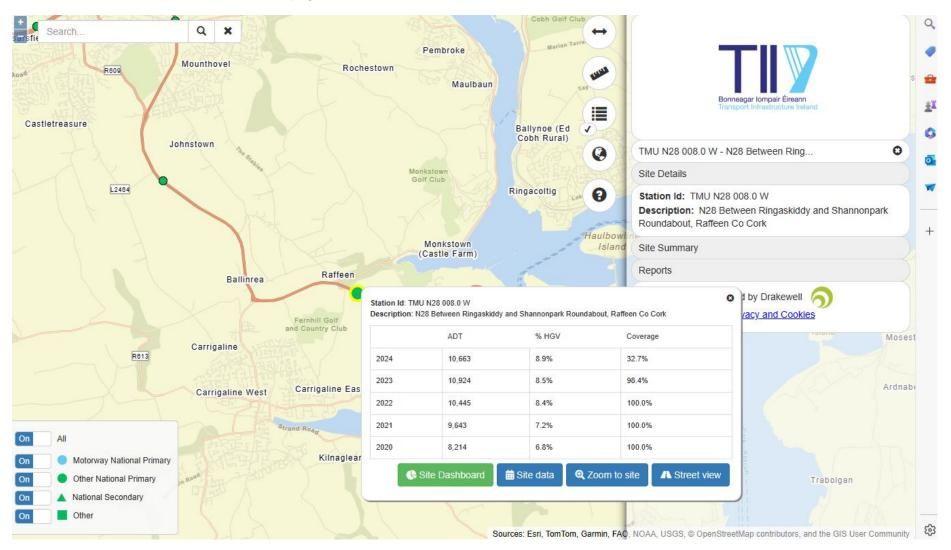
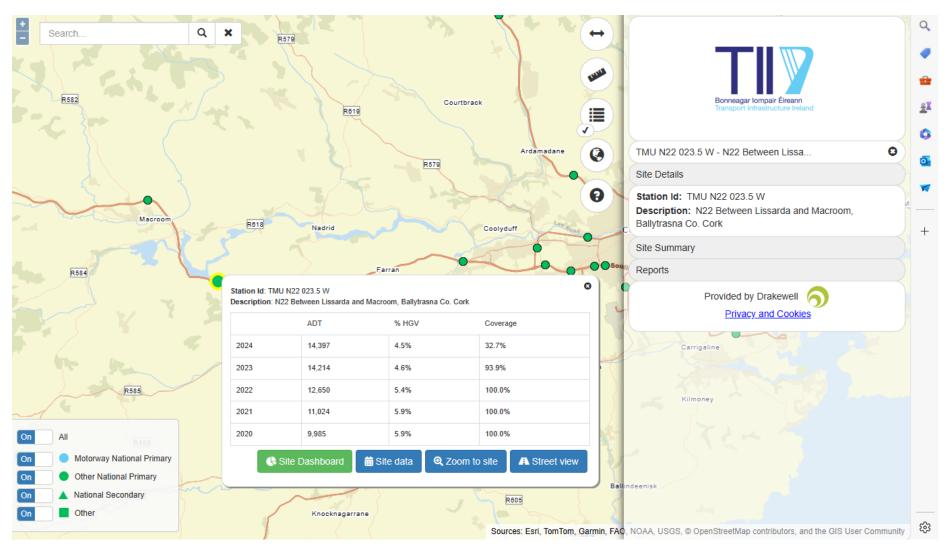
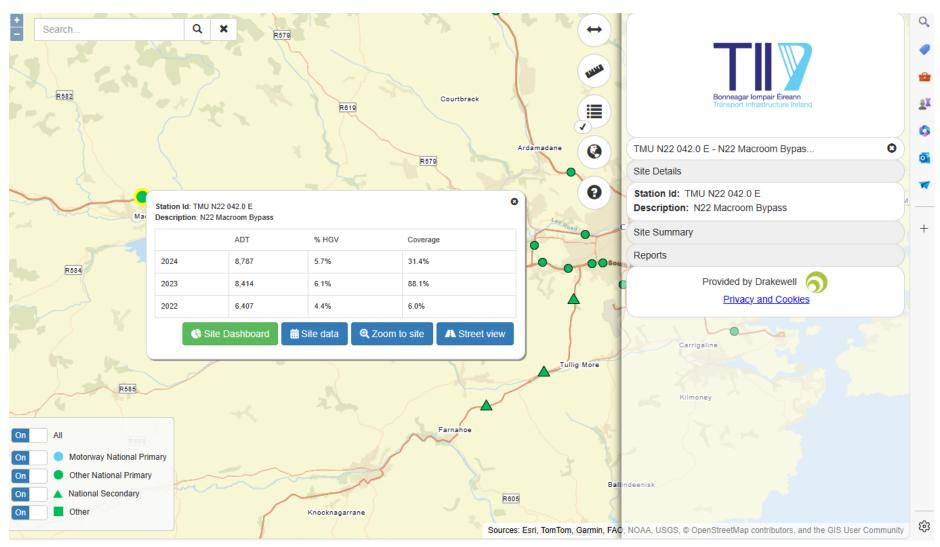


Automatic traffic count data, Link 1 – N28 between Ringaskiddy and Shannonpark, all vehicles by year and % hgv, (Transport Infrastructure Ireland) Web page accessed 01/05/2024

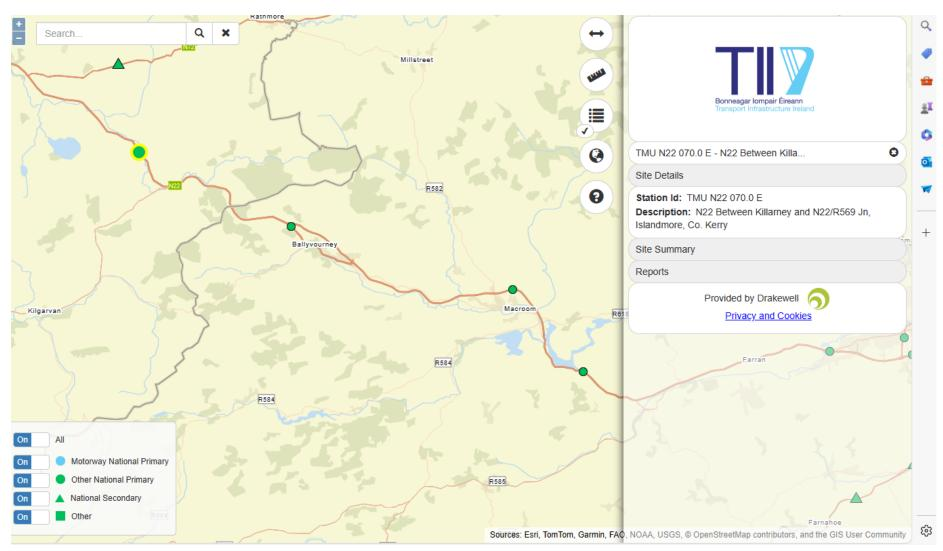




Automatic traffic count data, Link 2 – N22 between Lissarda and Macroom, all vehicles by year and % hgv, (Transport Infrastructure Ireland) Web page accessed 01/05/2024



Automatic traffic count data, Link 3 – N22 Macroom Bypass, all vehicles by year and % hgv, (Transport Infrastructure Ireland) Web page accessed 01/05/2024



Automatic traffic count data, Link 4 – N22 between Killarney and Islandmore, all vehicles by year and % hgv, (Transport Infrastructure Ireland) Web page accessed 01/05/2024